SS6G9 The student will explain the impact of location, climate, natural resources, and population distribution on Europe

a. United Kingdom and Russiab. Germany and Italy



ngdom



# United Kingdom

#### Location

- Off the coast of mainland Europe in the Atlantic Ocean
- Location makes it a hub for trade with other countries
- Made up of Great Britain, Northern Ireland, Scotland, & Wales





## **United Kingdom**

#### **Climate**

- Moderate climate with rainfall
- Gulfstream keeps weather mild
- Mild summers, cool winters
- Good for farming
- Has seasons

#### **Natural Resources**

- Coal, Petroleum
- Natural gas, Iron ore
- Gold, zinc, and lead
- Tin, limestone, salt, clay, chalk, gypsum, potash, sand, and slate
- Arable (good for growing crops) land
- Half land used for farms




# **United Kingdom**

## Population:

- Most citizens live in cities
- London has over 7 million people
- Most people work in service industry jobs:
  - Tourism
  - Health care
  - Education
  - Banking
  - Insurance

## Your turn

- What have you just learned?
- 1's talk to the 2's for 30 seconds
- then the 2's talk to the 1's for 30 seconds










## **Russia** Location

- Spans two continents;
  eastern Europe and
  northern Asia
- Shares a border with 15 other countries including China, North Korea, Finland, Norway, Poland, and Ukraine
- Eastern border is the North Pacific Ocean
- Northern border is the Arctic Ocean





## Russia

#### **Climate**

- Has only two seasons: winter and summer
- Harsh winters
- Ground is called permafrost: permanent frozen ground
- Siberia temperatures at -40 degrees.
- Western part of country is warmer

#### **Natural Resources**

- Forests for lumber
- Gold, aluminum ore
- Coal & iron, minerals, other metals
- Volga River largest in Europesource of hydroelectric power for industry
- Plenty of oil and gas in Siberia and Asian Russia- hard to reach
- Only 10% of land is arable

## Russia

## Population:

- Most people live in the west. The climate makes it difficult to live in the east.
- Larger cities like Moscow are in the west.
- More jobs are located in the west.
- 143.5 million (2013)

## Your Turn 3-2-1

- •3 types of Russia's natural resources
- 2 Russia's two seasons
- •1 fact about Russia's population





# Germany

#### Location

- Centrally located on the European Plain
- Germany is about the size of South Carolina, Georgia and Alabama combined.
- Land is generally three zones; Alps Mountains in the south, hilly to mountainous in the middle, plains in the north.
- Rhine River important to trade (over 800 miles long)
- Great highway system (Autobahr
- Eight major sea ports
- Fourteen airports



# Germany

#### **Climate**

- Marine climate
- Gulf Stream warms the region
- Enough rainfall to produce good crops
- Bavarian Alps have a climate that changes with their altitude
- Eastern Germany is further from the sea and has longer, colder winters and hot, dry summers

#### **Natural Resources**

- Iron ore, coal and potash
- Uranium, nickel, natural gas and copper
- Timber
- Rhine River used to transport goods
- 1/3 of land is arable

## Germany

## Population:

- Most people live in the west along the Rhine River where there are large industrial areas (more jobs)
- Most people live in urban areas
- Berlin largest city
- Most densely populated country in the European Union



# Mini quiz – no groaning, whining, or complaining!

- On the piece of paper, you did your quick write yesterday, write 1 – 4
- No grade just try hard!

- Germany is located
  - A. On the southern side of Russia
  - B. Centrally on the European Plain
  - C. On the same island as the United Kingdom
  - D. High in the Ural Mountains

- The reason that the Germany's climate is relatively mild is
- A. because they have a huge blower that blows hot air
- B. because of the Siberian Stream
- C. because of Global Warming
- D. because the Gulf Stream warms the region

- The word 'arable' means
  - A. Able to do something
  - B. Farmable land
  - C. Something that can fly (aero)
  - D. Land that is reserved for manufacturing

- Which statement about Germany's population is TRUE?
  - A. Most people live in the west along the Rhine River where there are large industrial areas (more jobs)
  - B. Most people live in the south near the Alps Mountains where there are large industrial areas (more jobs)
  - C. Germany is not a very populated country, but those who do live there live in Eastern Germany
  - D. Because of the accessibility to the water, most Germans live in the north near the North Sea and Baltic Sea.

# Ready? How much do you know?!

- Germany is located
  - A. On the southern side of Russia
  - **B.** Centrally on the European Plain
  - C. On the same island as the United Kingdom
  - D. High in the Ural Mountains

- The reason that the United Kingdom's climate is relatively mild is
- A. because they have a huge blower that blows hot air
- B. because of the Siberian Stream
- C. because of Global Warming
- D. because the Gulf Stream warms the region

- The word 'arable' means
  - A. Able to do something
  - **B.** Farmable land
  - C. Something that can fly (aero)
  - D. Land that is reserved for manufacturing

- Which statement about Germany's population is TRUE?
  - A. Most people live in the west along the Rhine River where there are large industrial areas (more jobs)
  - B. Most people live in the south near the Alps Mountains where there are large industrial areas (more jobs)
  - C. Germany is not a very populated country, but those who do live there live in Eastern Germany
  - D. Because of the accessibility to the water, most Germans live in the north near the North Sea and Baltic Sea.





#### Location

- Located on long, boot-shaped peninsula
- Surrounded on three sides by Mediterranean Sea
- Shares border with France, Switzerland, Austria and Slovenia
- Include islands of Sicily & Sardinia
- 8 major seaports for trade



#### **Climate**

- Mediterranean climate
  - Rain is rare in summer
  - Cloudy and rainy winters
- Alps block cold air
- Sahara Desert sends dry air into Italy
- Mountain area climate changes with altitude
- Northern Italy has enough rain for growing crops




#### **Natural Resources**

- Natural gas, marble, and granite
- Coal, mercury, zinc and potash
- Arable land=grapes & olives
- World's top wine maker
- 50,000 Italians are fishermen
- Anchovies, sardines, sponges and coral exports
- Most raw materials imported

## Population:

- Half the people live in Northern Italy
- Most people live in urban areas around Naples, Rome, Milan, and Turin
- Twice the size of Georgia but has 7 times as many people
- Capital and largest city is Rome



# Things to think about . . .

- If Italy is about twice the size of Georgia but has 7 times as many people, which has the higher population density?
- What industry is supported by Italy's shape?
- What climate features contribute to Italy's agriculture industry?