

Did you know?

Jo Harry

Africa is one of the earth's seven

continents.

OCEANUS

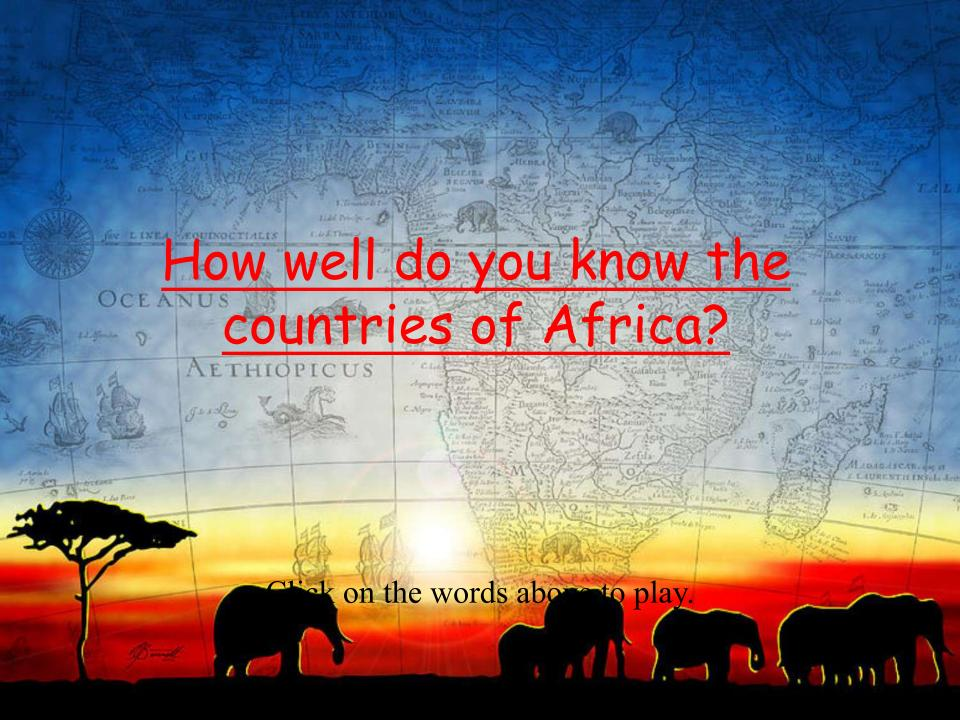
• The earliest evidence of human beings comes from Africa.

14

Geography

Africa is one of the earth's seven continents. There are many different countries on the continent of Africa. Play these games to learn more about the geography of Africa and world.

> Click on these links to play some geography game



Africa was the home of four great civilizations; Nubia, Ghana, Mali and Songhay.

OCEANUS

C. P. S. Stati

Jassalen

Songhay Enter

Enter

Nubia

Enter

Mali

Enter

Enter each of the circles. Start with Nubia, then Ghana, then Mali, and finally Songhay

Ghana



Ghana developed in West Africa between the Niger and the Gambia Rivers.

The rivers helped Ghana to grow rich because they were used to develop trade. Ghana also collected taxes from traders who passed through the kingdom. The people called their nation Wagadu.

1.1. 100

Ghana had few natural resources except salt and gold

Ghanaian warriors used iron tipped spears to subdue their enemies.

ir f.org/ mai/nj r/cen.er/m g/t 1 h

YOU DON'T NEED TO WRITE THIS

"The King . . . (wears). . . necklaces round his neck and bracelets on his forearms and he puts on a high cap decorated with gold and wrapped in a turban of fine cotton. He (meets people) in a domed pavilion around which stand ten horses covered with gold-embroidered materials...and on his right, are the sons of the (lesser) kings of his country, wearing splendid garments and their hair plaited with gold.

primary source that describes the court of one king of Ghana. Complete the worksheet on the modified reading.

de tere

10th century geographer All a skri, cented in Corpus of Early Arabic

Ghana relied on trade and trade was made faster and bigger with the use of the camel.



Renter

encarta.msn.com/media_4615


IN LINEA REQUINOCTIALIS

OCEANUS

11. Amer 57

L. Ir S ... Katir

Islamic Mosque in Ghana



After 700 AD, the religion of Islam began to spread over northern Africa.


Musicia warriors came into Ghana and fought with the non-Islamic people there. This weakened the great civilization of Ghana.

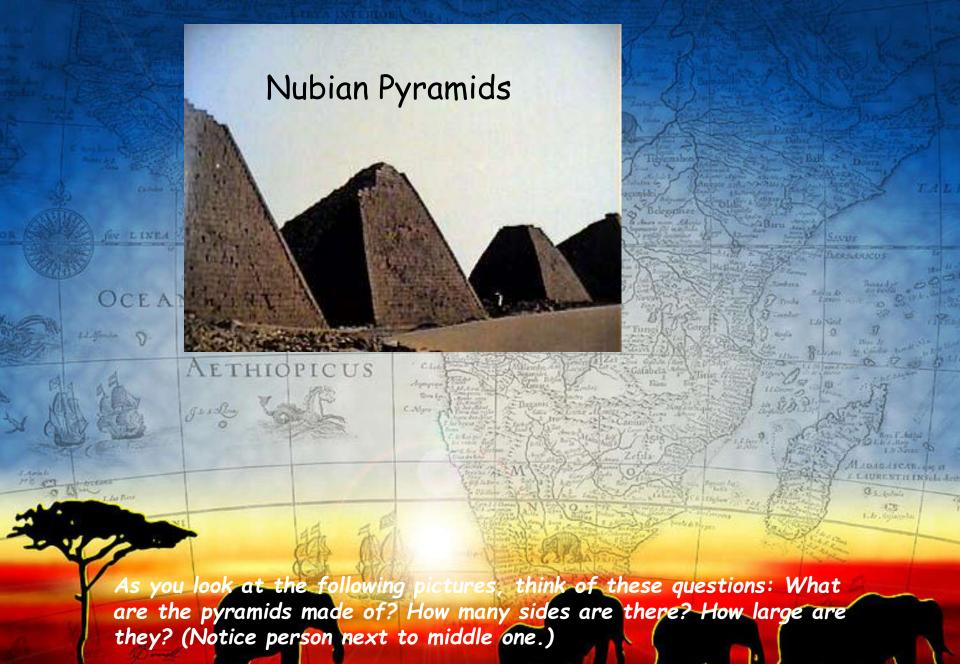
1.1. 1.1.





Nubia was a great civilization that developed along the Nile River south of Egypt. They shared many of the same cultural traits as Egypt such as religion, architecture and art.





community-2 webty for the

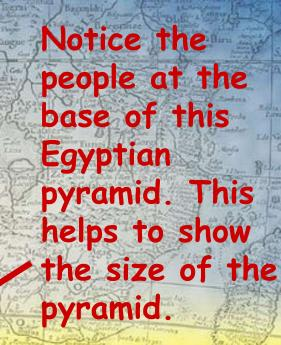


www.calstatela.edu/ faculty/acolvil/sediments.html

These are the pyramids of Egypt. Compare them to those of Nubia.

Le trin





-101


C.S. Quitant

http://www.saxakali. m COL ASP/ima0007 aif

The Land of Nubia

Justin

For many centuries, the people and culture of Ancient Nubia were a mystery to the world. Even the Ancient Greeks wrote about an advanced culture that was mostly unknown to other civilizations of the time.



Ancient Nubia resources: gold, ivory, copper, frankincense and ebony.

ubia was also known as Kush and he Land of the Bow (archery).

AETHIOPICUS

Jacolon

1 for it Pin

Catro

They were often at war with Egypt, to the North. From about 2,000 to 1,000 BC, Egypt controlled Nubia but when Egypt weakened, Nubia come north and conquered Egypt (800-700 BC.)

A frankincense tree. The resin was used to make good smelling incense.

L. A. M.



A powerful king named Sundiata ruled this area from around 1230–1255 AD

OCEANUS

IN LINEA REQUINDCTIALIS

C. it's whether

Perhaps the greatest king of Mali was Mansa Musa (1312-1337). He developed the gold and salt trade of Mali.

Mansu Musa: Lord of th

Mansa Musa was a Muslim, meaning he followed the religion of Islam. He built many mosques in western Africa.

1/p1c/i

IN LINEA REQUINCE

OCEANUS

Contraction of the second

AE.

Jasol

In 1324 Mansa Musa made a pilgrimage to Mecca, with 60,000 servants and followers and 80 camels carrying more than 4,000 pounds of gold to be distributed among the poor.

1.4. 4.1

LINEA MEQUINOCTIALIS

C. S. S. Martin

Ja and Em

OCEANUS

When Mansa Musa died there were no kings as powerful as he was to follow.

Berbers came from the south and destroyed Mali Although Mali fell, another advanced African kingdom took its place, the kingdom of Songhay.



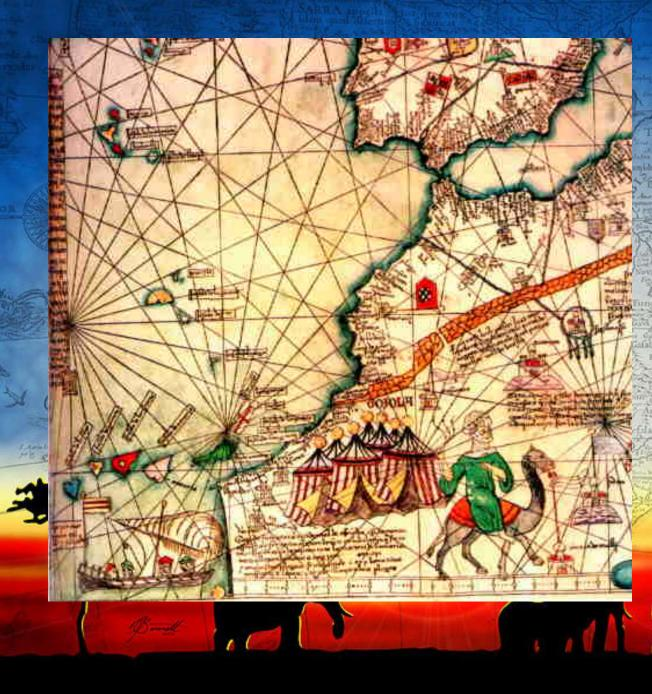
1.4 Shen di

The Berbers still live in North Africa. This picture, taken in 1893, shows a Berber group.




to S - Ration



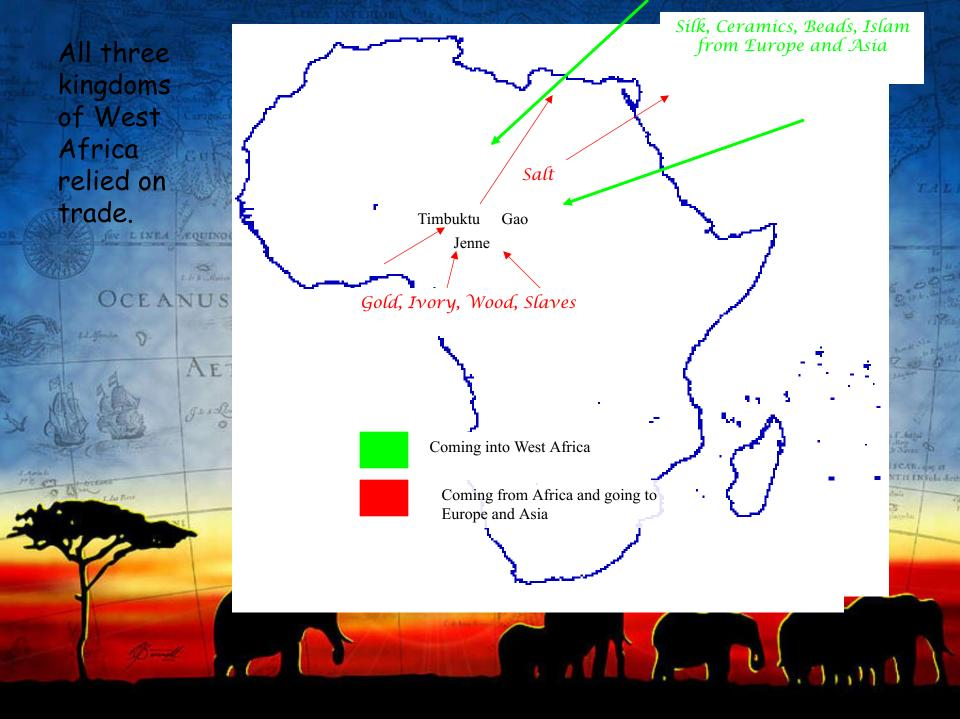


This map was created in 1375. The same trade routes were used by the merchants of the Songhay kingdom.

What kinds of pictures do you see on the map and why do you think the mapmaker put them there?



The picture above is one artist's idea of what the great Songhay leader, Sunni Ali might have looked like. Sunni Ali saw that the most Mali was weakening and he led his soldiers to conquer the area. He began the kingdom of Songhay. He also set up a complex government to rule all the lands he had conquered.





G.S. quints

Sunni Ali died in 1492 CE. His son took over the rule of Songhay but he did not accep Islam as a religion.

One of Sunni Ali's generals, named Muhammad Ture, overthrew the new king and made himself king of Songhay. Islam was reinstated

Con.

1 de april

Cabre

This is a photo of a mosque, or place of worship for Muslims, in western Africa. Many mosques were built of local materials.

- Change

For more detailed information on Songhay, click on the picture.

Songhay remained a rich and strong kingdom under Muhammad Ture's rule. It had a complex government centered in the city of Gao, and great centers of learning. But later rulers were not as powerful. In the late 1500s, Morocco invaded Songhay to take its rich trade routes. Moroccans had a new weapon, the gun, and the army of Songhay did not. This led to the fall of

So

