5 Themes of Geography

FUNDAMENTAL TOOLS FOR STUDYING THE WORLD

LOCATION

- Where is it?
- Absolute Location
 - O Latitude: °North or °South
 - OLongitude: °East or °West
 - × Atlanta, GA is 33°N, 84°W
- Relative Location
 - O Georgia is north of Florida, south of Tennessee, west of South Carolina, and East of Alabama

LOCATION




PLACE

- What is it like?
- Physical Characteristics
 - O Rivers, Lakes, Mountains, Valleys
 - ➤ Chattahoochee River, Jackson Lake, Pine Forest
- Cultural Characteristics
 - O People, Culture, Language, Religion, Landmarks
 - ➤ Small Town, English, Spanish, Tanger Outlet, Trains

PLACE











REGION

- O
- How are places similar of different?
 - O Political Regions
 - OCultural Regions
 - O Environmental Regions
 - O Landform Regions
 - O Agricultural Regions
 - ➤ How is Tanger Outlet divided?

REGION









MOVEMENT

- How do people, goods, and ideas move from one location to the other?
- Transportation
 - OTrains, Planes and Automobiles
 - \times I 985,
 - × HWY 20
 - × Atlanta Hartsfield Jackson Airport

MOVEMENT

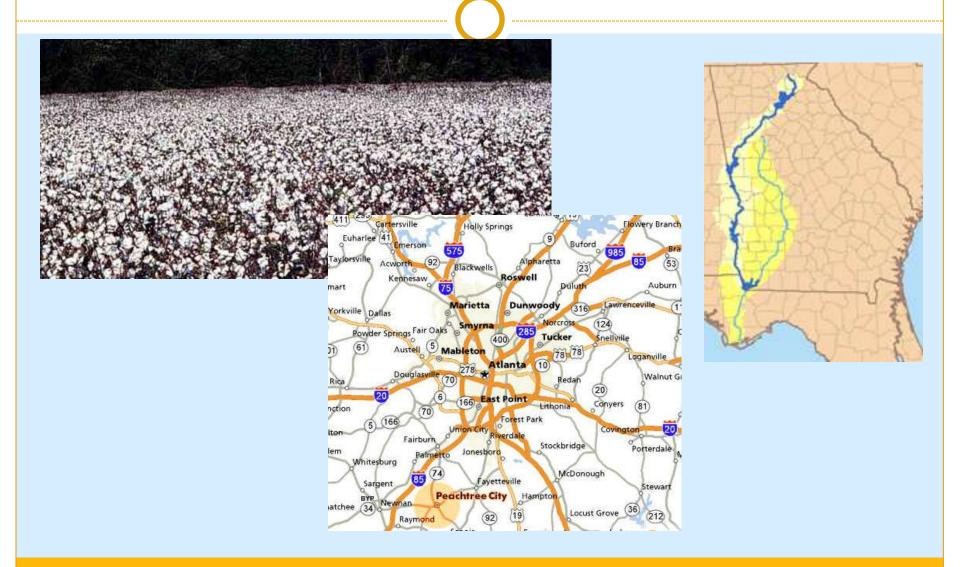


HUMAN-ENVIRONMENT INTERACTION

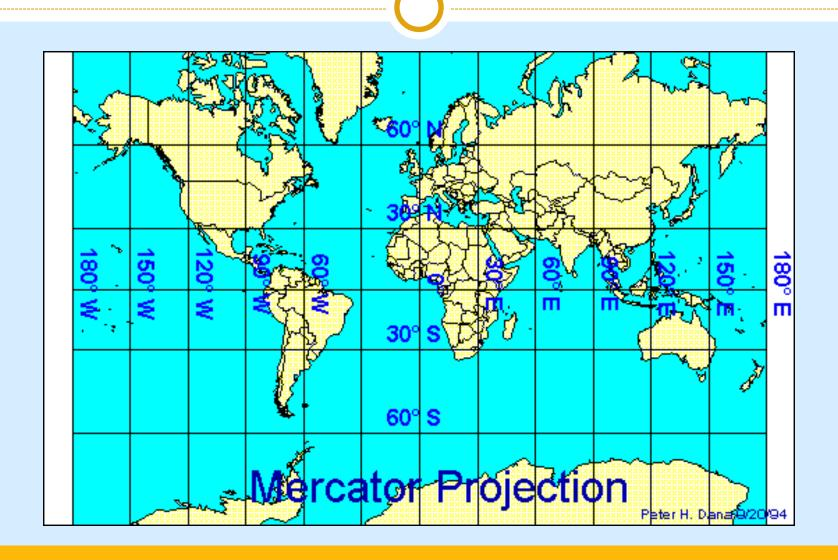
- How do people relate to the physical world?
- People ...
 - OAdapt to their environment
 - O Modify their environment
 - O Depend on their environment

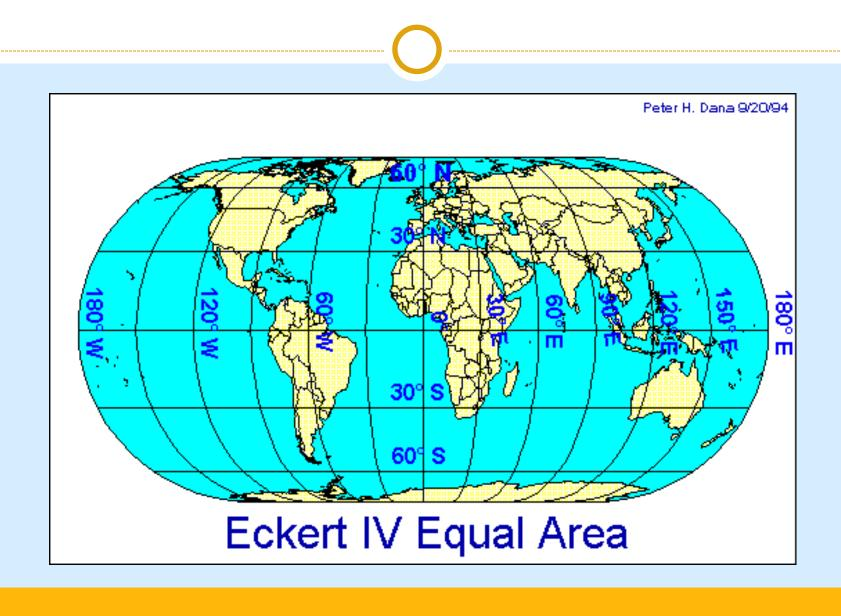
 - ➤ Farming in south Georgia
 - **Interstates**

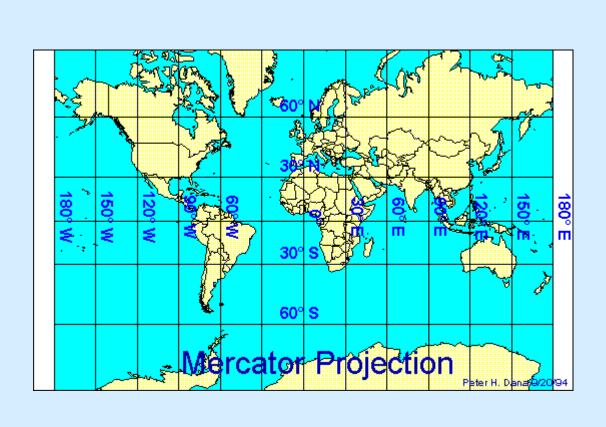
HUMAN-ENVIRONMENT INTERACTION

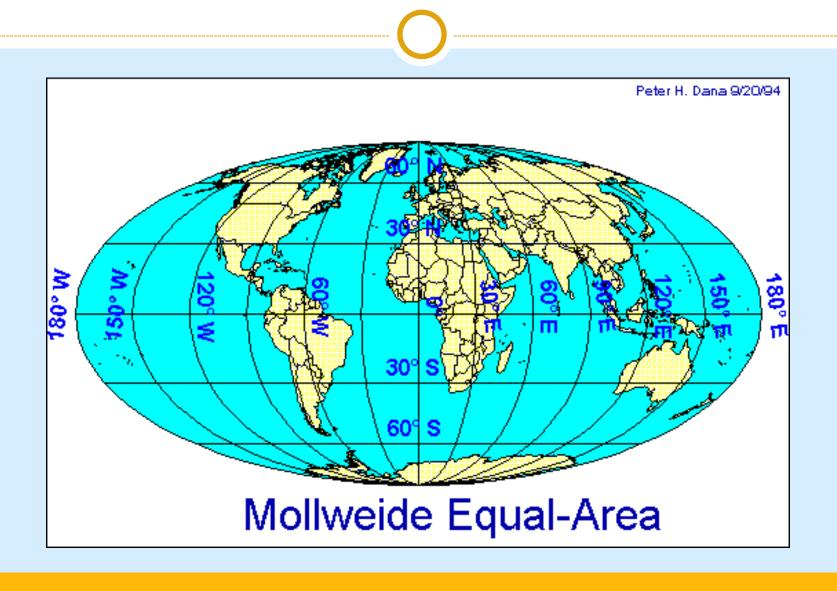


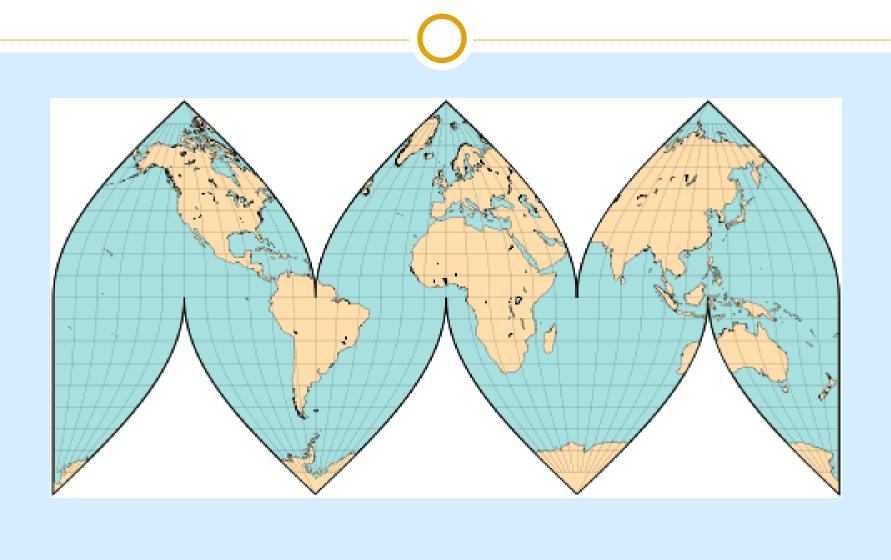
Map Projections

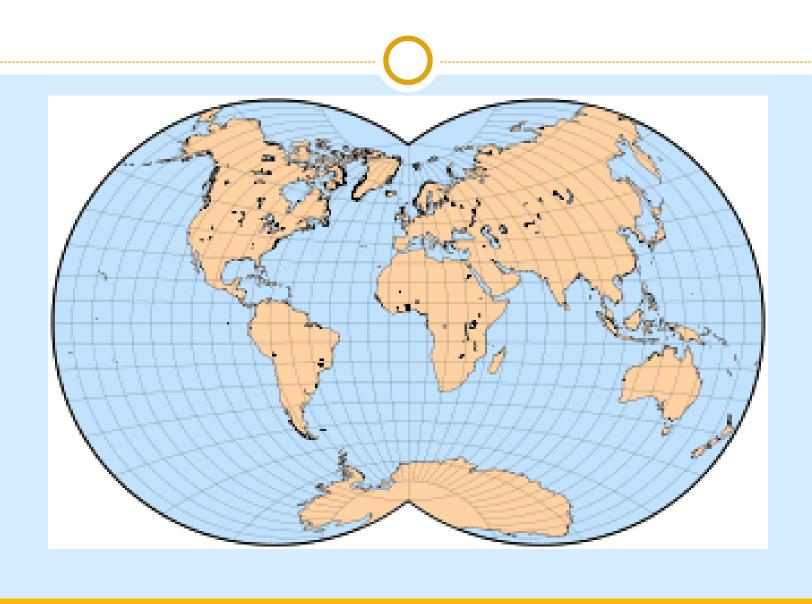












Map Types

- Physical Maps
- Political Maps
- Thematic Maps
 - O Cartograms

Physical Map



Political Map



Cartogram

