

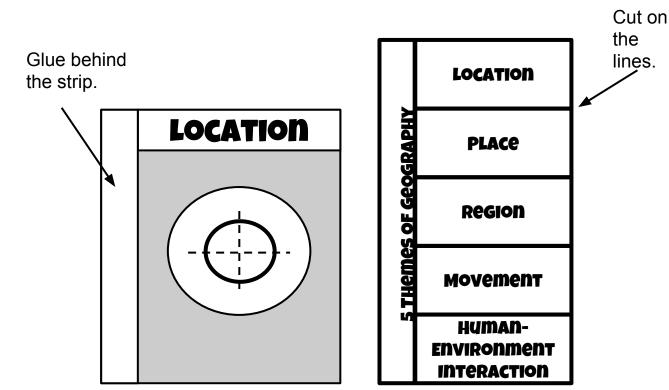
An interactive notebook unit that includes exploratory activities and notebook flippables!





FIVE THEMES OF GEOGRAPHY

Want to get your kids engaged with the five themes of geography? Well, you've come to the right place! Included in this unit you will find:

- 1. A reading on the five themes of geography that is sized to be put into an interactive notebook.
- 2. A notebook flippable that students can use to take notes on each theme and illustrate them for better understanding.
- 3. A short quiz for formative assessment.
- 4. Four exploratory activities for students to test out their newly acquired knowledge. Included are four post cards describing different places in the United States. In each postcard, three different themes of geography are described. This would work great as a station activity or a museum activity where these are hung around the classroom. They are also sized to fit into a notebook.
- 5. An answer key for the post card activity.
- 6. A PowerPoint Presentation for whole group correction of the postcards.
- 7. Black and white flippables for each theme. Students could glue these into their notebooks and describe the different examples they are gathering from the postcards.
- 8. A color set of the flippables.
- 9. A final project and rubric that asks the students to create a new place in the world based on the five themes.








THE FIVE THEMES OF GEOGRAPHY

Geography is the study of the earth, it's land, it's people and it's environments. When you study geography, you should be looking at five distinct themes.

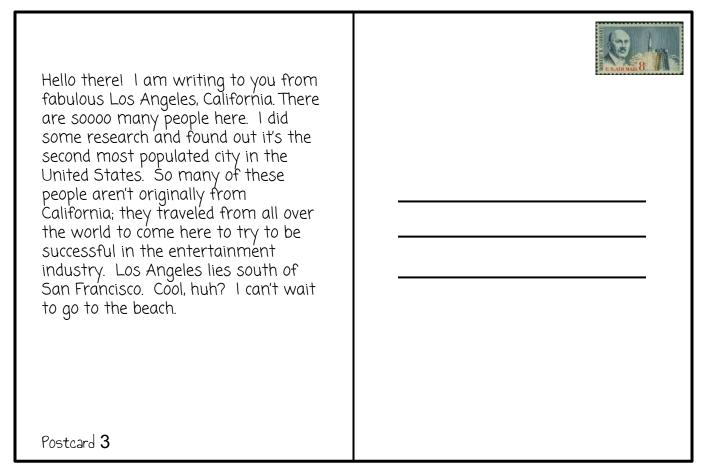
LOCATION		Location describes where something is on earth. You can have absolute location, which describes exactly where it is located. To do this you could use degrees of latitude and longitude or an exact address. You can also describe a place using relative location. This is when you describe it in relation to another place. You might say it is near, above, west of, etc.
PLACE		Place describes the physical and human characteristics of a place. Physical characteristics are things like terrain, height above sea level, landforms and climate. One human characteristic, a place has, is population.
Region		Region describes the similarities you may find in a place. These can include language, culture and similar historical background.
Movement	X	Movement describes how people, goods, information and culture got to a particular place.
HUMAN- ENVIRONMENT INTERACTION		Human - Environment Interaction describes how humans have changed a particular place (such as through canals, highways, etc.) and how humans adapt to the environment around them (like wearing jackets in cold climates).

Directions: Cut out the entire flippable. Cut the lines in between each theme up to the side bar. Place glue on the back of the sidebar and glue into notebook.

LOCATION **PLACE 5 THEMES OF GEOGRAPHY** Region **Movement HUMAN-ENVIRONMENT INTERACTION**



After driving all night we have finally, arrived in Atlanta (the GPS says we are at (33.7489° N, 84.3900° W). It is not here so hot some people call it Hotlanta! Being from the north I find it so interesting that almost everyone here speaks with a southern accent. It is so much different from New England! Can't wait to see you again!	TOO I LINE OF THE PARTY OF THE
Postcard 2	



We are having an amazing time	
taking our road trip through New	
England. Although there are six	
different states, they are all	
connected by a similar historical	
background. Most of New	
England was founded by British	
colonists. Since it is January and	
really cold here, people tend to	
wear a lot of layers and even	
their roofs are slanted so the	
snow falls off. The region of New	
England is located east of New	
York state. While we're here, I	
think I'm going to go skiing!	
Postcard 4	

Answer Key

Each postcard includes three of the five themes of geography.

Postcard 1:

gorgeous lakes and mountains - Place subway that cuts right under the city - Human -Environment Interaction

Ellis Island - Movement

Postcard 2:

Atlanta (the GPS says we are at (33.7489° N, 84.3900° W). - Location
The heat - Place
Southern accent - Region

Postcard 3:

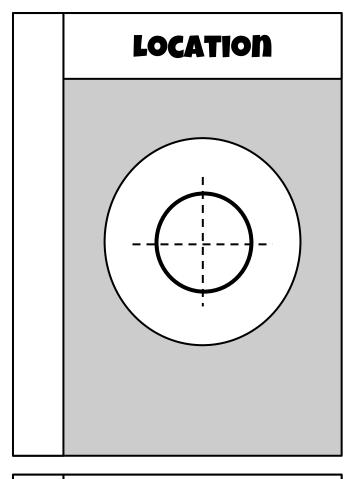
Population of Los Angeles - Place
People came to LA for the entertainment industry Movement

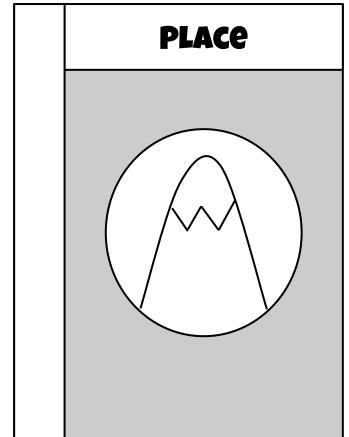
Los Angeles south of San Francisco - Location

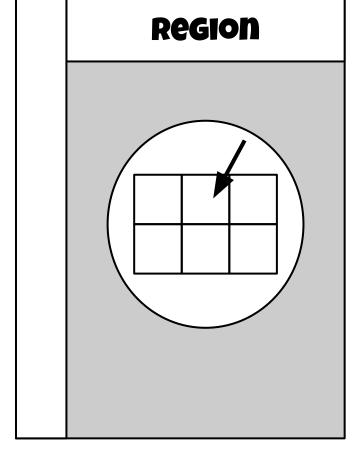
Postcard 4:

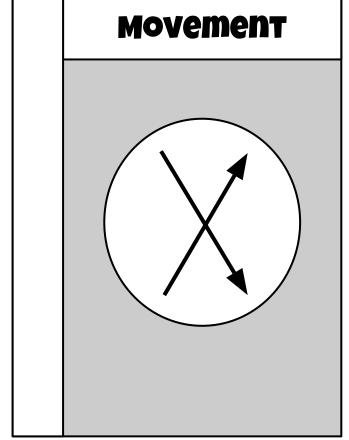
Similar history - Region Layers and slanted roofs - Human - Environment Interaction


East of New York - Location

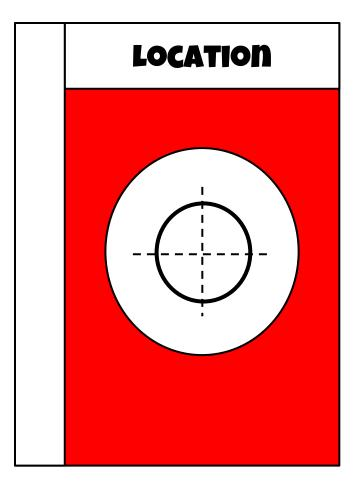





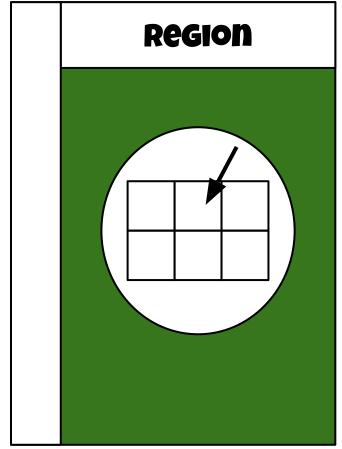


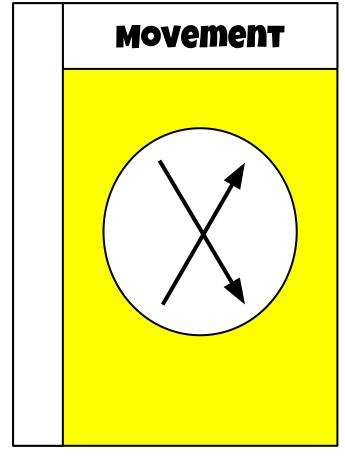


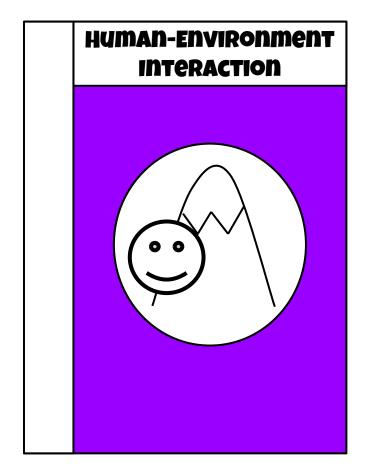












Thank you so much for making this purchase! To check out more activities for middle school social studies, content literacy, and my new math section visit my Teachers pay Teachers store at:

HTTP://www.teacherspayteachers.com/Store/Engaging-Them-All

To take a peek into my classroom and check out some FREEBIES! Visit my blog, to Engage them All at: www. toengagethemall.blospot.com.

FOLLOW ME ON FACEBOOK AT: HTTPS://WWW.FACEBOOK.

CHECK ME OUT ON TWITTER: HTTPS://TWITTER.COM/KWILKINSTCHR

If you have any difficulty with this product, please consider contacting me (engagingthemall@gmail.com) before leaving a rating. I am more than happy to work with you to make your purchase excellent!

