




Center for Early Reading

Unit 5 Geology

Digital Components

Grade 4



Digital Components

Amplify Core Knowledge Language Arts




Contents Geology Digital Components

Lesson 1	Area of Study Cards
Lesson 1	Earth Image Card
Lesson 1	Geology Image Cards
Lesson 1	Purpose for Reading/The Big Question
Lesson 1	Evidence Collector's Chart 11
Lesson 2	Purpose for Reading/The Big Question
Lesson 2	Commas Poster
Lesson 2	Suffixes Poster
Lesson 3	Purpose for Reading/The Big Question
Lesson 4	Purpose for Reading/The Big Question
Lesson 4	Earthquake Pamphlet
Lesson 5	Purpose for Reading/The Big Question
Lesson 6	Purpose for Reading/The Big Question
Lesson 6	Commas Poster Addition
Lesson 6	Quotation Marks Poster
Lesson 7	Purpose for Reading/The Big Question

Lesson 7	Volcano Wiki Entry
Lesson 7	Wiki Entry Rubric
Lesson 7	Wiki Entry Editing Checklist
Lesson 7	Volcano Graphic Organizer
Lesson 8	Purpose for Reading/The Big Question
Lesson 9	Purpose for Reading/The Big Question
Lesson 10	Purpose for Reading/The Big Question
Lesson 11	Purpose for Reading/The Big Question
Lesson 11	Adjectives Chart
Lesson 12	Purpose for Reading/The Big Question
Lesson 12	World Map
Lesson 12	Descriptive Paragraph Example
Lesson 13	Purpose for Reading/The Big Question
Lesson 13	Geology Riddle
Lesson 14	Purpose for Reading/The Big Question
Recommer	nded Resources for <i>Geology</i>

. 25 26 27 28 29 30 31 32 33 34 35 36 37 38 39 40



Geography

the study of the characteristics

of the earth's surface	



Ecology

the study of relationships betwee environment

en living things	and their	

Lesson	1		Unit	5		2
--------	---	--	------	---	--	---



Archaeology

the study of past human life and activities by examining bones, tools, and other objects left behind

 -
-
-
-
_
-
-
-
-
-
_
-

Geology


the study of the earth's character and the forces and processes that



eristics, what it is made of,
at shape and change it

Lesson	1		Un	it	5		4
--------	---	--	----	----	---	--	---

EARTH IMAGE CARD












Listen and read to learn how people's observations over time led to our modern understanding of what the earth is made of and how it has changed.


THE BIG QUESTION

How did people's understanding of what was happening on Earth's surface change over time?

		EVIDENCE COLLECTOR'S CHART
napter #	What is the cause?	What evidence is there?
	At some point, Pangaea broke apart and the pieces slowly moved apart over a long period of time.	
	Tectonic plates move very slowly due to the heat and pressure in Earth's mantle.	
	Material in the mantle moves beneath stuck rocks at a fault, causing pressure to build over time and then suddenly release as the rocks break and slip past each other, shaking the ground.	



		EVIDENCE COLLECTOR'S CHART		
Chapter #	What is the cause?	What evidence is there?		
	Tremendous pressure and heat in the mantle force magma in a chamber below Earth's crust to move upward through a crack in Earth's surface.			
	Rocks are created, destroyed, and recreated in a never- ending cycle.			
	Over time, weathering breaks rocks into smaller pieces and erosion moves these pieces to new locations.			

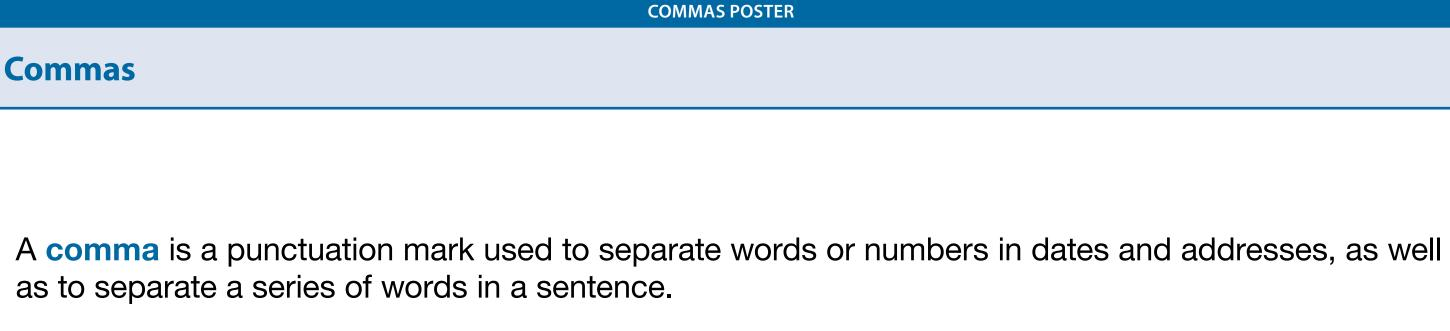


Chapter #	What is the cause?	What evidence is there?	Letter
	Tectonic plates subduct underneath one another and move up and down against each other, and magma pushes up into the crust.		
	Tectonic plates interact to create seafloor spreading and underwater subduction zones.		

Read to learn how new evidence led geologists to develop the theory of plate tectonics.

THE BIG QUESTION

How do tectonic plates and Earth's layers interact to change the surface of the earth?



Suffixes

A suffix is a syllable or syllables placed at the end of a root word to change the word's meaning and/ or to form a different word.

Read to closely examine the author's words, sentences, and literary devices for a deeper understanding of how Earth's tectonic plates and layers interact to change the surface of the earth.

THE BIG QUESTION

How do tectonic plates and Earth's layers interact to change the surface of the earth?

Read to understand how earthquakes occur and how they are connected to other natural forces.

THE BIG QUESTION

What happens beneath Earth's surface to cause earthquakes?

EARTHQUAKE PAMPHLET



A: An earthquake! Earthquakes are caused by tectonic plates moving!

Q: What are tectonic plates?

A: Tectonic plates are HUGE sections of Earth's crust.

Q: Why do tectonic plates move?

A: The plates fit tightly together, but can move because of heat and pressure from the slowly moving material in the mantle underneath them.

Q: How does tectonic plate movement cause an earthquake?

A: When tectonic plates move, they take huge blocks of rock with them. Sometimes, these blocks can get stuck against each other along a fault. Even though the blocks are stuck, the material in the mantle below keeps moving, causing pressure to build. When enough pressure builds, the stuck blocks slip past one another, releasing energy that causes the ground to shake.

Q: Can we stop an earthquake? A: No.

Read to learn more about what causes earthquakes and what happens as a result of them.

THE BIG QUESTION

What happens beneath Earth's surface to cause earthquakes?

Read to learn about volcanoes and how they relate to tectonic plate boundaries.

THE BIG QUESTION

How do scientists determine where volcanoes might develop?

Commas

A comma is a punctuation mark used to separate words or numbers in dates and addresses, as well as to separate a series of words in a sentence.

A **comma** is also used to indicate that a pause is needed in a sentence. When used with quotation marks, a comma helps to set off a quotation from the rest of a sentence and indicates that a pause is needed.

Quotation Marks

Quotation marks are punctuation marks used to show exactly what a person says or has said (dialogue). They are also used when copying the exact words from a written text.

Read to understand the significance of volcano myths and how they were used in early civilizations to explain volcanoes and volcanic activity.

THE BIG QUESTION

How do volcano myths help explain volcanic activity?

VOLCANO WIKI ENTRY

Volcano

Description

A volcano is a hill or mountain that forms over a crack in Earth's crust from which lava erupts.

Location

Volcanoes occur all over the world, particularly along tectonic plate boundaries and above hotspots.

Types of Volcanoes

There are three types of volcanoes:

- active
- dormant
- extinct

An active volcano has erupted in the past 10,000 years and is likely to erupt again. A dormant volcano is considered active but has not erupted for a very long time—several hundred years, for example. An extinct volcano has not erupted for at least 10,000 years. An extinct volcano no longer has a chamber full of magma beneath it, so it is not expected to erupt again.

Additional Information

Volcanoes can be creative forces. They can add new land to our planet and bring minerals from deep inside the earth to the surface. Volcanoes can also be dangerous and destructive. They can fill the air with poisonous gases and hot ash. They can also release rivers of lava that destroy everything in their path. Volcanoes can add things to Earth's surface but can also destroy things on Earth's surface.

References

The Changing Earth (2014)





	WIKI ENTRY RUBRIC						
	Exemplary	Strong	Developing				
Introduction	Initial section(s) provide accurate, general information related to location and type of volcano.	Initial section(s) provide accurate information related to either location or type of volcano, but not both.	Initial section(s) provide information loosely related to location and/or type of volcano.	Init rel vol			
Body	Additional sections provide increasingly specific information about the volcano.	Additional sections provide more information about the volcano.	Additional sections provide some information about the volcano.	Ad to vol			
Conclusion	A final statement provides a thought-provoking summative or closing reflection about the volcano.	A final statement provides a summative or closing reflection about the volcano.	The summative or closing nature of the final statement is unclear.	Nc			
Structure of	All sentences in sections are presented logically.	Most sentences in sections are presented logically.	Some sentences in sections are presented logically.	Cc in			
the Piece	All information has been paraphrased.	Most information has been paraphrased.	Some information has been paraphrased.	Lit [:] pa			

You may correct capitalization, punctuation, and grammar errors while you are revising. However, if you create a final copy of your writing to publish, you will use an editing checklist to address those types of mistakes after you revise.

Beginning

nitial section(s) lack information related to location and type of volcano.

Additional sections provide little o no information about the volcano.

lo final statement is provided.

Connections between sentences n sections are confusing.

Little information has been baraphrased.

WIKI ENTRY EDITING CHECKLIST

Wiki Entry Editing Checklist

	card, place a effective effect			
Meaning (It sounds right when I read it aloud.)				
All my sentences have a subject and predicate.				
I included all the words I wanted to write.				
I took out repeated words or information.				
I have checked how long my sentences are and split run-on sentences into two.				
I have used nouns and adjectives correctly.				
Format				
The volcano name is the title at the top.				
Each section of the entry has a heading.				
Indenting is not used.				
If lists are included, they are bulleted or numbered.				
There is a reference list at the end in the appropriate format.				
Capitals				
I began each sentence with a capital letter.				
I used capital letters for all proper nouns.				
I used capital letters for all words in titles or headings.				
Spelling				
I have checked the spelling for any words I was unsure of or my teacher marked.				
Punctuation				
• I read my writing piece aloud to check for commas at pauses and periods, question marks, and exclamation points at the ends of my sentences.				
I used commas and quotation marks in places where they belong.				

- I used commas and quotation marks in places where they belong.
- The titles in my reference list are underlined or in italics.

After checking for each type of edit, place a check here.

	VOLCANO GRAPHIC ORGANIZER Take Notes on a Volcano
Name of the Volcano	
Location of the Volcano	
Type of Volcano; Date of Last Eruption	
Description of Volcano or of Last Eruption	
Other Facts	

References for Volcano Wiki Entry			
Title Date S		Source (Book or Web Address)	

Read to learn about three classes of rocks and how the rock cycle changes them.

THE BIG QUESTION

How can changes in rocks over time be explained by the rock cycle?

Read to closely examine the author's words, sentences, and literary devices for a deeper understanding of different rock classes and the rock cycle.

THE BIG QUESTION

How can changes in rocks over time be explained by the rock cycle?

Read to learn how the powerful forces of weathering and erosion reshape Earth's surface.

THE BIG QUESTION


How do weathering and erosion continually reshape Earth's surface?

Read to closely examine the author's words, sentences, and literary devices for a deeper understanding of how weathering and erosion reshape Earth's surface.

THE BIG QUESTION

How do weathering and erosion continually reshape Earth's surface?

			ADJECTIVES CHART		
Article	Adjective(s)				
	General ————————————————————————————————————				
	Opinion/ Observation	Physical Description (size, shape, age, color)	Material	Origin	Purpo

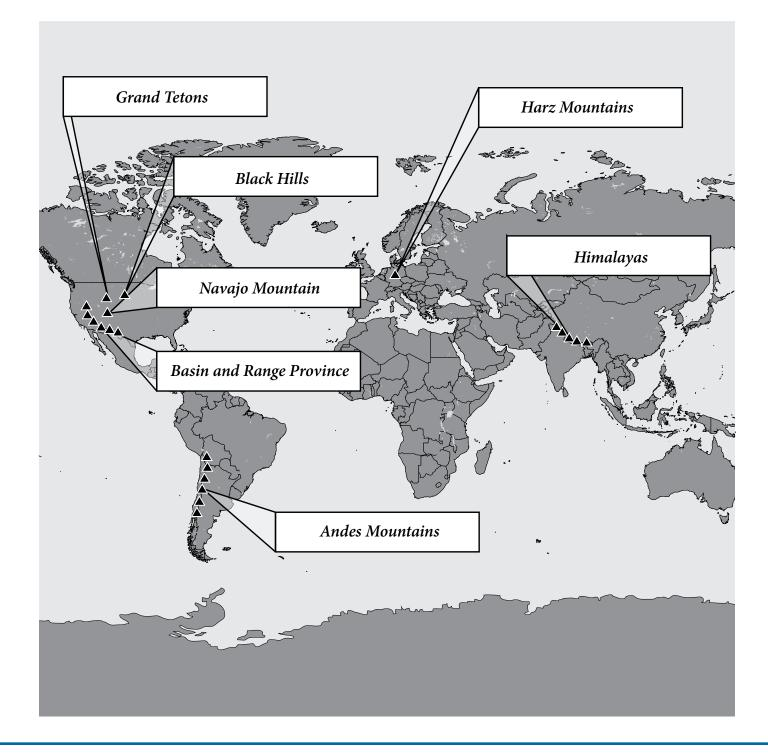


Read to understand how tectonic plates interact to form different types of mountains.

THE BIG QUESTION

How do the movements and forces of tectonic plates build mountains?

WORLD MAP



My name is Leah Lava, and I feel as hot as the sun! That's probably because I'm lava shooting down the side of an active volcano. I hear a deep rumble behind me as rocks and debris spew out of the mountain, and I wonder if the plume is still reaching toward the blackening sky like an opening umbrella. As soon as I feel the air touch me, I begin to cool down. Thank goodness! It was getting awfully hot. As I cool, I harden, forming igneous rock. After all that hot activity, I like feeling wind blow across me and rain rinse my body. Sometimes I get uncomfortable in the scorching sun or the freezing cold, but I feel calm listening to the birds chirping around me and tasting the water that trickles over me.

Read to discover how geological features on the seafloor are formed and how they affect the ocean life around them.

THE BIG QUESTION

How does the movement of tectonic plates shape and change the seafloor?

This word is the most important tool, Difficult to find, challenging to rule. It comes in many shapes and sizes And is often full of surprises. It's the one thing scientists need to uncover. It's the key to what they hope to discover.

Read to better understand unique characteristics of geological features on the seafloor.

THE BIG QUESTION

How does the movement of tectonic plates shape and change the seafloor?

Recommended Resources for Geology

For Students

The Earth/General Information

Extreme Earth Records, by Seymour Simon (Chronicle Books, 2012) ISBN 978-1452107851

Janice VanCleave's Earth Science for Every Kid: 101 Easy Experiments that Really Work, by Janice VanCleave (Wiley, 1991) ISBN 978-0471530107

Earthquakes

Earthquakes, by Seymour Simon (HarperCollins, 2006) ISBN 978-0060877156

Earthquakes (A True Book), by Ker Than (Children's Press, 2009) ISBN 978-0531168820

Earthquakes (Let's-Read-and-Find-Out Science, Stage 2), by Franklin M. Branley (HarperCollins, 2005) ISBN 978-0064451888

Earthquakes and Tsunamis, by Patricia O'Brien (Teaching and Learning Company, 2009) ISBN 978-1573105422

Earthquakes and Volcanoes FYI: For Your Information, by Melissa Stewart (HarperCollins, 2008) ISBN 978-0060899516

Inside Earthquakes, by Melissa Stewart (Sterling Children's Books, 2011) ISBN 978-1402781636

I Survived #5: I Survived the San Francisco Earthquake, 1906 (Scholastic, 2012) ISBN 978-0545206990

Minerals, Rocks, and Fossils

Best Book of Fossils. Rocks. and Minerals, by Chris Pellant (Kingfisher, 2000) ISBN 978-0753452745

Everybody Needs a Rock (For the Junior Rockhound), by Byrd Baylor (Aladdin, 1985) ISBN 978-1416953975

Find Out About Rocks and Minerals: With 23 Projects and More Than 350 Photographs, by Jack Challoner (Armadillo, 2013) ISBN 978-1843227472

Geology Rocks! 50 Hands-On Activities to Explore the Earth, by Cindy Blobaum (Williamson, 1999) ISBN 978-1885593290

If You Find a Rock, by Peggy Christian (HMH Books for Young Readers, 2008) ISBN 978-0152063542

Let's Go Rock Collecting (Let's-Read-And-Find-Out Science, Stage 2), by Roma Gans (HarperCollins, 1997) ISBN 978-0064451703

National Geographic Kids Everything Rocks and Minerals, by Steve Tomecek (National Geographic Children's Books, 2011) ISBN 978-1426307683

National Geographic Readers: Rocks and Minerals, by Kathleen Weidner Zoehfeld (National Geographic Children's Books, 2012) ISBN 978-1426310386

Rocks and Minerals (Eyewitness Books), by Dr. R.F. Symes (DK CHILDREN, 2008) ISBN 978-0756637774 Rocks and Minerals (Eye Wonder), by Caroline Bingham (DK CHILDREN, 2004) ISBN 978-0789497604 Rocks and Minerals: A Gem of a Book, by Simon Basher and Dan Green (Kingfisher, 2009)

ISBN 978-0753463147

Rocks: Hard, Soft, Smooth, and Rough (Amazing Science), by Natalie M. Rosinsky (Picture Window Books, 2002) ISBN 978-1404803343

Rocks in His Head, by Carol Otis Hurst (Greenwillow Books, 2001) ISBN 978-0060294038 Smithsonian Handbooks: Rocks and Minerals, Chris Pellant (DK ADULT, 2002) ISBN 978-0789491060 Smithsonian Handbooks: Gemstones, by Cally Hall (DK ADULT, 2002) ISBN 978-0789489852 Sticker Encyclopedia: Rocks and Minerals, (DK Publishing, 2010) ISBN 978-0756671426 The Complete Illustrated Guide To Minerals, Rocks & Fossils Of The World, by John Farndon and Steve

Parker (Southwater, 2012) ISBN 978-1780192314

The Rock Factory: The Story About the Rock Cycle, by Jacqui Bailey (Picture Window Books, 2006) ISBN 978-1404819979

Tsunamis

Escaping the Giant Wave, by Peg Kehret (Aladdin Paperbacks, 2004) ISBN 978-0689852732

High Tide in Hawaii, by Mary Pope Osborne (Random House, 2003) ISBN 978-0375806162

How Does an Earthquake Become a Tsunami?, by Linda Tagliaferro (Raintree, 2009) ISBN 978-1410934543

Magic Tree House Fact Tracker #15: Tsunamis and Other Natural Disasters: A Nonfiction Companion to Magic Tree House #28: High Tide in Hawaii, by Mary Pope Osborne and Natalie Pope Boyce (Random House, 2007) ISBN 978-0375932212

I Survived #8: I Survived the Japanese Tsunami, 2011 (Scholastic, 2013) ISBN 978-0545459372

Volcanoes

How Does a Volcano Become an Island?, by Linda Tagliaferro (Raintree, 2009) ISBN 978-1410934550 Inside Volcanoes, by Melissa Stewart (Sterling, 2011) ISBN 978-1402781643 The Krakatau Eruption (A True Book), by Peter Benoit (Children's Press, 2011) ISBN 978-0531206287 The World's Most Amazing Volcanoes, by Anna Claybourne (Raintree, 2010) ISBN 978-1410937131 Volcano: The Eruption and Healing of Mount St. Helens, by Patricia Lauber (Simon & Schuster Books for Young Readers, 1993) ISBN 978-0689716799

Unit 5

Recommended Resources for Geology, continued

Volcano! The Icelandic Eruption of 2010 and Other Hot, Smoky, Fierce, and Fiery Mountains, by Judith and Dennis Fradin (National Geographic Kids) ISBN 978-1426308154

Volcanoes (A True Book), by Elaine Landau (Children's Press, 2009) ISBN 978-0531168868

Volcanoes (Let's-Read-and-Find-Out Science, Stage 2), by Franklin M. Branley (HarperCollins, 2008) ISBN 978-006445189

Volcanoes! (National Geographic Readers), by Anne Schreiber (National Geographic Children's Books, 2008) ISBN 978-1426302855

Volcanoes, by Seymour Simon (HarperCollins, 2006) ISBN 978-0060877170

Volcanoes and Earthquakes, by Susanna Van Rose (DK Publishing, 2008) ISBN 9780756637804

General Information

American Museum of Natural History Online Site for Kids http://www.amnh.org/ology/

Discovery Presents: Plate Tectonics http://dsc.discovery.com/tv-shows/discovery-presents/videos/understanding-volcanoes-plate-tectonics.htm

Earthquakes

Real-Time Earthquake Map http://earthquake.usgs.gov/earthquakes/map/

The Virtual Museum of the City of San Francisco www.sfmuseum.net/1906/ew8.html

USGS: Earthquakes for Kids http://earthquake.usgs.gov/learn/kids/

Volcanoes

Discovery Photo Galleries: Pillars of Ash and Fountains of Fire: Volcanic Marvels Pictures http://dsc.discovery.com/tv-shows/curiosity/topics/volcanic-marvels-pictures.htm

Discovery Presents: Lava Flow http://dsc.discovery.com/tv-shows/discovery-presents/videos/understanding-volcanoes-lava-flow.htm

Discovery Presents: Pele: Goddess of Fire http://dsc.discovery.com/tv-shows/discovery-presents/videos/understanding-volcanoes-pele-goddess-offire.htm

Discovery: Raging Planet: The Most Active Volcano on Earth http://dsc.discovery.com/tv-shows/other-shows/videos/raging-planet-the-most-active-volcano-on-earth.htm

Discovery Presents: Underwater Volcanoes

http://dsc.discovery.com/tv-shows/discovery-presents/videos/understanding-volcanoes-underwatervolcanoes.htm

For Teachers

The Earth/General Information

Plate Tectonics, by Rebecca Johnson (Lerner Publications, 2005) ISBN 978-0822530565 (ages 11 and up) Mapping the Deep: The Extraordinary Story of Ocean Science, by Robert Kunzig (Norton & Norton, 2000)

ISBN 978-0393320633

Earthquakes

Earthquakes, Volcanoes, and Tsunamis: Projects and Principles for Beginning Geologists, by Matthys Levy and Mario Salvadori (Chicago Review Press, 2009) ISBN 978-1556528019

Volcanoes

The Year Without Summer: 1816 and the Volcano That Darkened the World and Changed History, by William Klingaman (St. Martin's, 2014) ISBN 978-1250042750

Earthquakes

National Geographic: Inside Earthquakes http://video.nationalgeographic.com/video/inside-earthquake

Tsunamis

National Geographic: Tsunamis 101 http://video.nationalgeographic.com/video/101-videos/tsunami-101

Volcanoes

Discovery Presents: Lava Junkies http://www.discovery.com/tv-shows/discovery-presents/videos/understanding-volcanoes-meet-the-lavajunkies.htm

Discovery Presents: Mt. Saint Helens http://www.discovery.com/tv-shows/discovery-presents/videos/understanding-volcanoes-mt-saint-helens. htm

Discovery Presents: Images from Pompeii http://www.discovery.com/tv-shows/discovery-presents/videos/understanding-volcanoes-images-frompompeii.htm



Core Knowledge Language Arts Amplify.

Editorial Staff

Susan Lambert, Vice President, CKLA Julie Weintraub, Senior Account Manager Elizabeth Wade, PhD, Managing Curriculum Developer Patricia Erno, Managing Curriculum Developer Jamie Raade, Senior Curriculum Developer Amber McWilliams, ELL Specialist Christina Cox, Copy Editor Julia Cantuaria, Associate Marketing Manager

Project Management

Matthew Ely, Director of Operations Jennifer Skelley, Senior Producer Leslie Johnson, Associate Project Manager

Design and Graphics Staff

Todd Rawson, Design Director Julia Sverchuk, Creative Director Erin O'Donnell, Senior Designer

Contributors

Ann Andrew, Desirée Beach, Leslie Beach, Brian Black, Stephanie Cooper, Tim Chi Ly, Nicole Crook, Stephen Currie, Kira Dykema, Carol Emerson, Jennifer Flewelling, Mairin Genova, Marc Goldsmith, Christina Gonzalez Vega, Stephanie Hamilton, Brooke Hudson, Carrie Hughes, Sara Hunt, Rowena Hymer, Jason Jacobs, Leslie Johnson, Annah Kessler, Debra Levitt, Bridget Looney, Christina Martinez, Sarah McClurg, Julie McGeorge, Evelyn Norman, Chris O'Flaherty, Cesar Parra, Leighann Pennington, Heather Perry, Tim Quiroz, Maureen Richel, Jessica Richardson, Carol Ronka, Laura Seal, Cynthia Shields, John Starr, Carmela Stricklett, Alison Tepper, Karen Venditti, Carri Waloven, Michelle Warner, Rachel Wolf

> Center for Early Reading Amplify.

Core Knowledge Language Arts Core Knowledge Foundation

Series Editor-in-Chief E. D. Hirsch Jr. President Linda Bevilacqua Editorial Staff Mick Anderson Robin Blackshire Laura Drummond Emma Earnst Lucinda Ewing Sara Hunt Rosie McCormick Cynthia Peng Liz Pettit Tonya Ronayne Deborah Samley Kate Stephenson Elizabeth Wafler James Walsh Sarah Zelinke

Acknowledgments

These materials are the result of the work, advice, and encouragement of numerous individuals over many years. Some of those singled out here already know the depth of our gratitude; others may be surprised to find themselves thanked publicly for help they gave quietly and generously for the sake of the enterprise alone. To helpers named and unnamed we are deeply grateful.

Contributors to Earlier Versions of These Materials

Susan B. Albaugh, Kazuko Ashizawa, Kim Berrall, Ang Blanchette, Nancy Braier, Maggie Buchanan, Paula Coyner, Kathryn M. Cummings, Michelle De Groot, Michael Donegan, Diana Espinal, Mary E. Forbes, Michael L. Ford, Sue Fulton, Carolyn Gosse, Dorrit Green, Liza Greene, Ted Hirsch, Danielle Knecht, James K. Lee, Matt Leech, Diane Henry Leipzig, Robin Luecke, Martha G. Mack, Liana Mahoney, Isabel McLean, Steve Morrison, Juliane K. Munson, Elizabeth B. Rasmussen, Ellen Sadler, Rachael L. Shaw, Sivan B. Sherman, Diane Auger Smith, Laura Tortorelli, Khara Turnbull, Miriam E. Vidaver, Michelle L. Warner, Catherine S. Whittington, Jeannette A. Williams.

We would like to extend special recognition to Program Directors Matthew Davis and Souzanne Wright, who were instrumental in the early development of this program.

Schools

We are truly grateful to the teachers, students, and administrators of the following schools for their willingness to field-test these materials and for their invaluable advice: Capitol View Elementary, Challenge Foundation Academy (IN), Community Academy Public Charter School, Lake Lure Classical Academy, Lepanto Elementary School, New Holland Core Knowledge Academy, Paramount School of Excellence, Pioneer Challenge Foundation Academy, PS 26R (the Carteret School), PS 30X (Wilton School), PS 50X (Clara Barton School), PS 96Q, PS 102X (Joseph O. Loretan), PS 104Q (the Bays Water), PS 214K (Michael Friedsam), PS 223Q (Lyndon B. Johnson School), PS 308K (Clara Cardwell), PS 3330 (Goldie Maple Academy), Sequoyah Elementary School, South Shore Charter Public School, Spartanburg Charter School, Steed Elementary School, Thomas Jefferson Classical Academy, Three Oaks Elementary, West Manor Elementary.

And a special thanks to the CKLA Pilot Coordinators, Anita Henderson, Yasmin Lugo-Hernandez, and Susan Smith, whose suggestions and day-to-day support to teachers using these materials in their classrooms were critical.

Kelsie Harman Liz Loewenstein

Bridget Moriarty Lauren Pack

Consulting Project Management Services

Additional Consulting Services

Erin Kist Carolyn Pinkerton Scott Ritchie Kelina Summers

Design and Graphics Staff

ScribeConcepts.com



© 2015 The Core Knowledge Foundation and its licensors www.coreknowledge.org

Cover © 2017 Amplify Education, Inc. and its licensors www.amplify.com

All Rights Reserved.

Core Knowledge Language Arts and CKLA are trademarks of the Core Knowledge Foundation.

Trademarks and trade names are shown in this book strictly for illustrative and educational purposes and are the property of their respective owners. References herein should not be regarded as affecting the validity of said trademarks and trade names.

Illustration and Photo Credits

age fotostock / age fotostock / SuperStock: Cover, 4
Clover / Clover / SuperStock: 1
CnApTaK / Shutterstock: 5
EastVillage Images / Shutterstock: 2
Everett Collection / Everett Collection / SuperStock: 19
imagebroker.net / imagebroker.net / SuperStock: 7
Ivan Vdovin / age fotostock / SuperStock: 8
Jim Sugar / Jim Sugar / SuperStock: 6/25
khd / Shutterstock: 3
Micha Rosenwirth / Shutterstock: 5
Ortahisar Rock Castle, Cappadocia, Turkey (photo) / Samuel Magal, Sites & Photos Ltd. / Bridgeman Images: 9

Regarding the Shutterstock items listed above, please note: No person or entity shall falsely represent, expressly or by way of reasonable implication, that the content herein was created by that person or entity, or any person other than the copyright holder(s) of that content.